## THE ANCIENT MONUMENTS AND ARCHAEOLOGICAL AREAS ACT 1979 ENTRY IN THE SCHEDULE OF MONUMENTS

The monument known as Clach an Tursa, standing stones and enclosure, Lewis, comprises three large stones, one standing and the other two prostrate (one broken), and an area around them in which related remains may survive. The area to be scheduled measures 25m NE-SW by 12m, to include the upright and two fallen stones, the later enclosure and an area around and between them in which evidence relating to their erection and use may survive. The above ground remains of modern fencelines are not included in the scheduling, to allow for their maintenance. The monument, which lies in the Parish of Uig and the County of Ross and Cromarty as shown outlined in red on the Plan annexed and executed as relative hereto

is hereby


included in the Schedule of Monuments appearing to the Scottish Ministers to be of national importance compiled and maintained by them under section 1(1) of the Ancient Monuments and Archaeological Areas Act 1979.

Subscribed by Sheenagh Adams, Director of Heritage Policy with Historic Scotland, being an officer of the Scottish Ministers at Edinburgh on the 27<sup>HL</sup> day of January Two thousand and five, before this witness Lesley Macdonald, of Longmore House, Salisbury Place, Edinburgh.

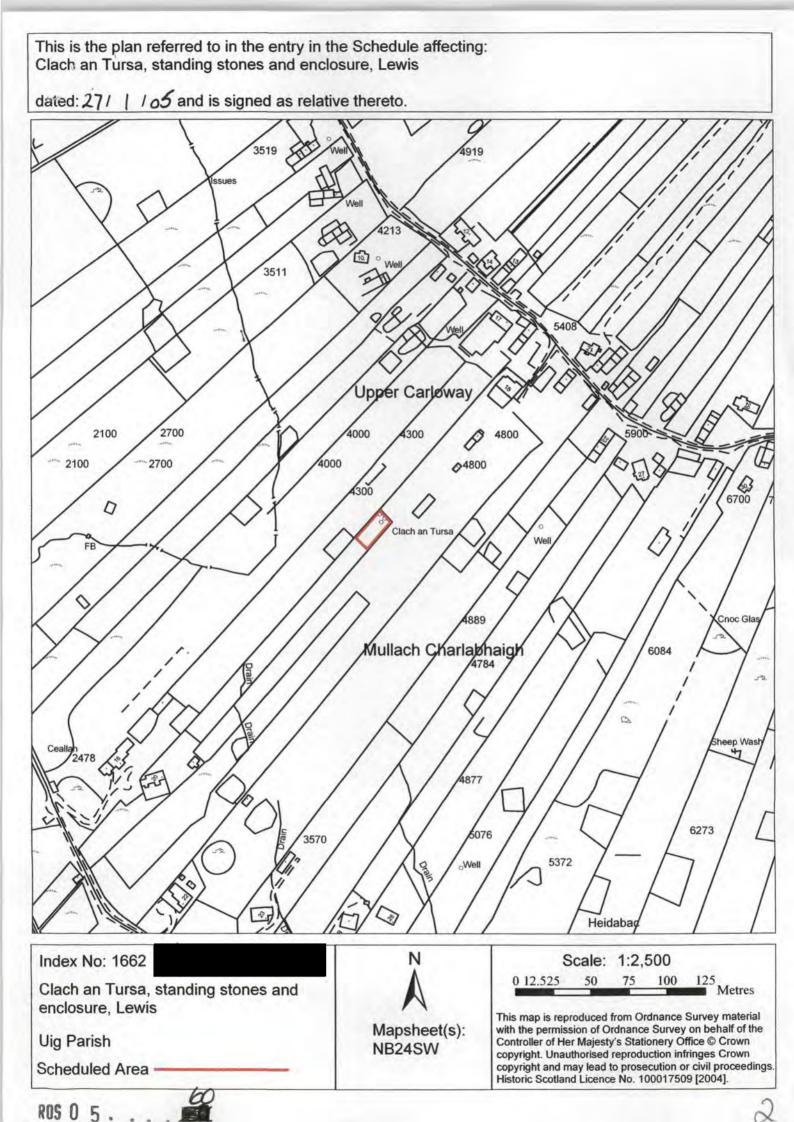
Director of Heritage Policy


Register on behalf of the Scottish Ministers in the Register of the County of Ross and Cromarty.

An Officer of the Scottish Ministers REGISTERS OF SCOTLAND GENERAL REGISTER OF SASINES COUNTY OF ROSS & CROMARTY FICHE 60 FRAME 1 2 1 APR 2005



1662





## Cos S THE ANCIENT MONUMENTS AND ARCHAEOLOGICAL AREAS ACT 1979

Entry in the Schedule of Monuments

## \$52764947603

2005

Re: The Monument known as Clach an Tursa, standing stones and enclosure, Lewis

in the Parish of Uig and County of Ross and Cromarty

Search Sheet No: 2483

Historic Scotland Longmore House Salisbury Place Edinburgh

-

MFA06394